

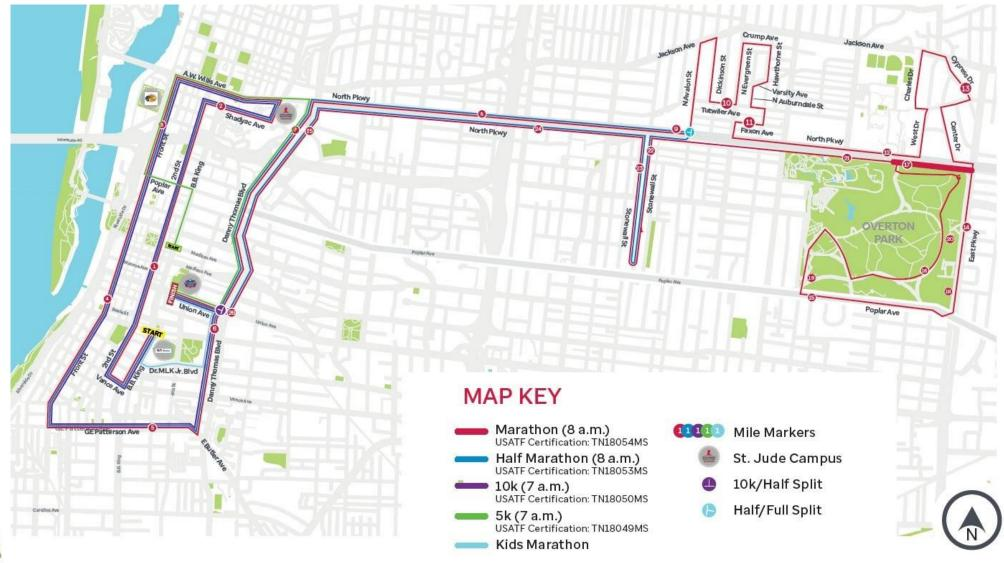
MATA Detours for 2022 St. Jude Memphis Marathon

Friday, December 2 at 12 p.m. to Saturday, December 3 at 5 p.m.



Marathon Course Map

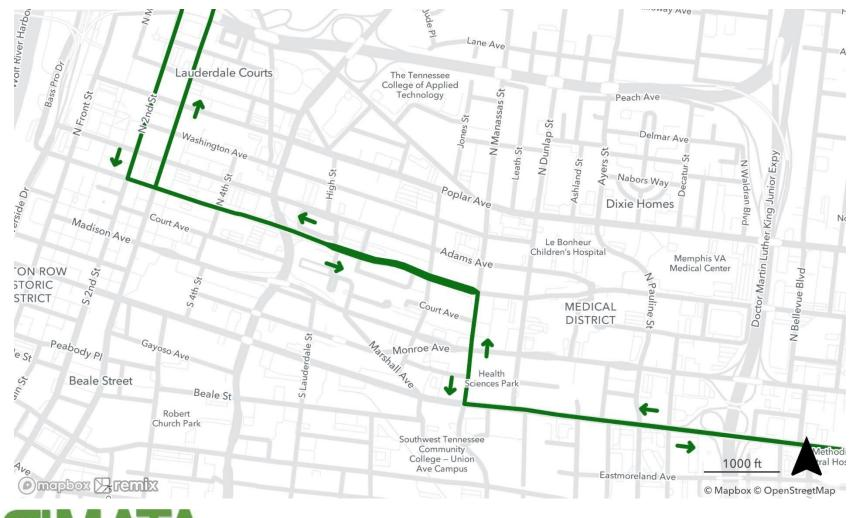






Effective Friday, December 2,





2022 after 11:00 a.m. until theend of the day

Route 1 Outbound

South on Second

Left on Jefferson

Right on Manassas

Left on Union

Continue regular route

Route 1 Inbound

West on Union
Right on Manassas
Left on Jefferson
Right on B.B. King
Continue regular route



Saturday, December 3 Detour

- All bus routes normally starting and ending at Hudson Transit Center will instead begin and end at one of these four locations until 5 p.m.
- Greenlaw and N. 3rd (Routes 8, 11, 40)
- Manassas and Jackson (Routes 19, 28, 52, 53)
- Madison and Manassas (Health Sciences Park) (Routes 1, 2, 50)
- Harbert and Bellevue (Routes 4, 12, 13, 34, 36, 39, 57)
- Detour shuttle will provide connection between these four locations



• MATA Trolleys will not start service until 12 p.m. but will run their regular routes



Outbound Directions:

Start at Greenlaw and N. Third

Left on N. Third

Right on Chelsea

Right on Manassas

Left on Jackson

Right on Watkins

Watkins becomes Cleveland

Right on Poplar

Left on Manassas

Left on Union

Right on Bellevue

Right on Lamar

Right on Harbert

Connecting to these routes at the four transfer points: 1,2,4,12,13,19,28,34,36,39,42,50,52,53,57



Detour Shuttle from Greenlaw and N. Third to Harbert and Bellevue Klondike Park Bickford Ave Lyndale Ave SPEEDWAY St. Jude Children's Research Hospital TERRACE Forrest Ave Snowden Junior High School The Tennessee College of Applied Technology Lauderdale Courts Memphis Zoo Le Bonheur Children's Hospital COTTON ROW HISTORIC DISTRICT MEDICAL DISTRICT Southwest Tennessee Community College – Union Ave Campus Central High School P E Butler Ave Vance Junior High School Peabody Ave Carr Ave o Harbert Ave Georgia Avenue Elementary School

igbee Ave © Mapbox © OpenStreetMap

Inbound Directions:

Start at Harbert and Bellevue

Left on Bellevue

Left on Union

Right on Manassas

Right on Madison

Left on Cleveland

Cleveland becomes Watkins

Left on Jackson

Right on Thomas

Left on Chelsea

Left on N. Third

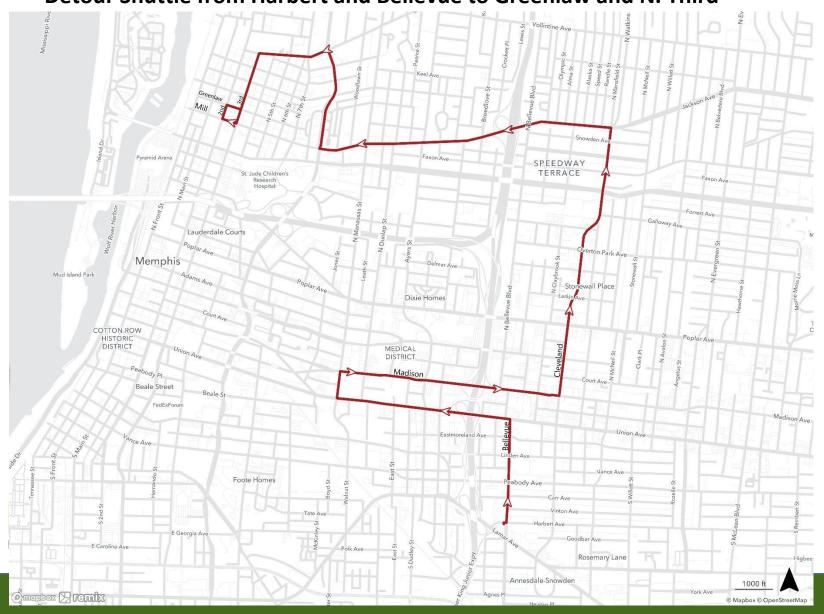
Right on N. Second

Right on Greenlaw

Connecting to these routes at the four transfer points: 1,2,4,12,13,19,28,34,36,39,42,50,52,53,57



Detour Shuttle from Harbert and Bellevue to Greenlaw and N. Third



Route 1 Union





Directions:

Route 1 Outbound

Start at Madison and Manassas Right on Dunlap Left on Union Continue regular route

Route 1 Inbound

Head west on Union Right on Manassas Right on Madison

Connecting routes: 2, 50

Route 2 Madison





Directions:

Route 2 Outbound

Start at Madison and Manassas Left on Dunlap Right on Adams Continue regular route

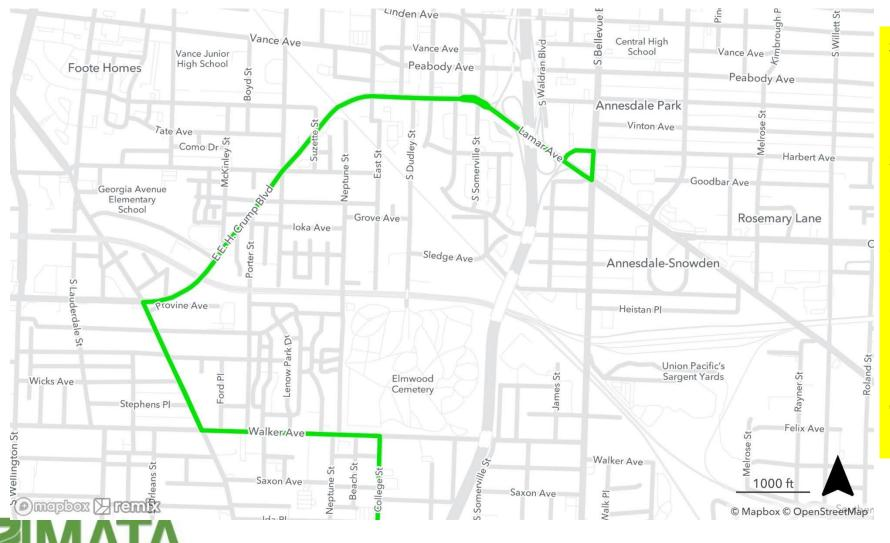
Route 2 Inbound

Head west on Adams
Left on Dunlap
Right on Union
Right on Manassas
Right on Madison

Connecting routes: 1,50

Route 4 Walker





Directions: Route 4 Outbound

Start at Harbert and Bellevue
Right on Bellevue
Right on Lamar which becomes Crump
Left on Mississippi
Continue regular route

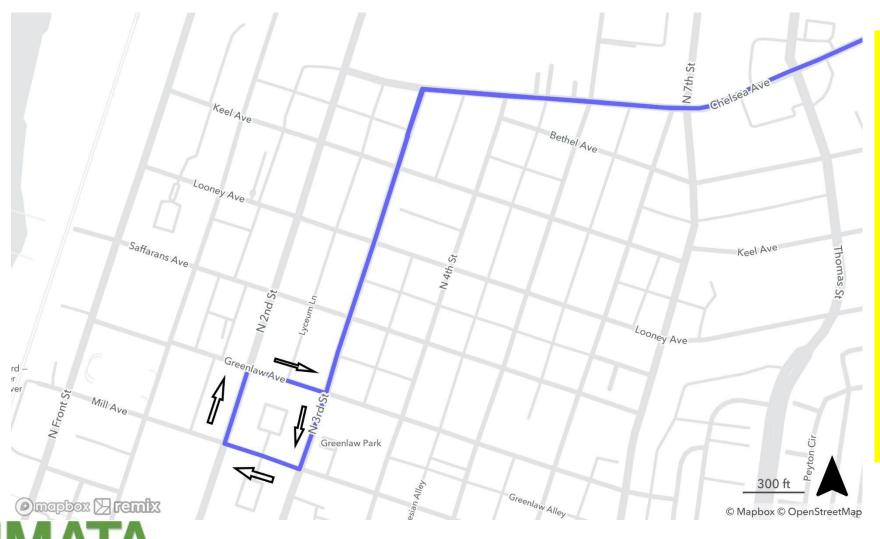
Route 4 Inbound

Head north on Mississippi Right on Crump which becomes Lamar Left on Harbert

Connecting routes: 12,13,34,36,39,42,57

Route 8 Chelsea and Highland





Directions:
Route 8 Outbound
Start at Greenlaw and N. Third
Left on N. Third
Continue regular route

Route 8 Inbound
Head south on N. Third
Right on Mill
Right on N. Second
Right on Greenlaw

Connecting routes: 11 and 40



Route 12 Mallory

Saturday, December 3, 2022 Detour until 5 p.m.

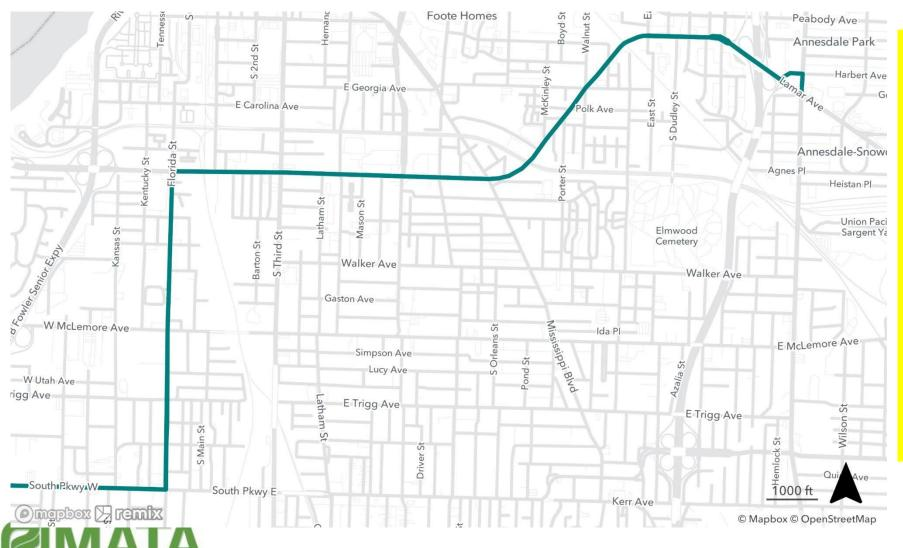
Directions:
Route 11 Outbound

Start at Greenlaw and N. Third Left on N. Third Continue regular route

Route 11 Inbound
Head south on N. Third
Right on Mill
Right on N. Second
Right on Greenlaw

Connecting routes: 8 and 40





Directions:

Route 12 Outbound

Start at Harbert and Bellevue
Right on Bellevue
Right on Lamar which becomes Crump
Left on Florida
Continue regular route

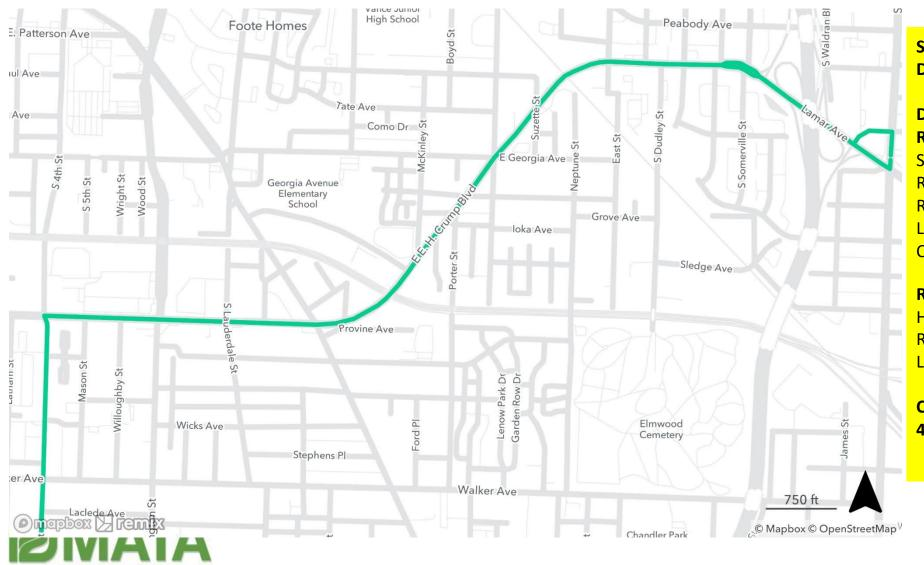
Route 12 Inbound

Head north on Florida
Right on Crump which becomes Lamar
Left on Harbert

Connecting routes: 4,13,34,36,39,42,57

Route 13 Mallory





Directions:

Route 13 Outbound

Start at Harbert and Bellevue
Right on Bellevue
Right on Lamar which becomes Crump
Left on Fourth
Continue regular route

Route 13 Inbound

Head north on Fourth
Right on Crump which becomes Lamar
Left on Harbert

Connecting routes: 4,12,34,36,39,42,57

Directions:

Route 19 Outbound

Start at Manassas and Jackson Left on Jackson Left on Breedlove Continue regular route

Route 19 Inbound

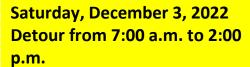
Head west on Jackson
Right on Thomas
Right on Chelsea
Right on Manassas
Stop at Manassas and Jackson near
side

Connecting routes: 28, 52, 53



Route 19 Vollintine Dunlap St Hunter Ave Leath St Hubert Av€ Tully St Chelsea Ave Brown Ave Kney St University St ■VollintinerAve■ Doctor Martin Luther King Junior Expy ▲Vollintine A Alaska St N Willett St Randle St N McNeil St Bellevue [N 7th Snowden Ave Faxon Ave SPEEDWAY Rhodes hildren's irch ital TERRACE Faxon Ave Forrest Ave N Dunlap St Galloway Ave Memphis Zoo St Overton Park Ave Delmar Ave Claybra Stonewall Place 1000 ft e Blvd Dixie Homes © Mapbox © OpenStreetMap

MEMPHIS AREA TRANSIT AUTHORITY



Directions:

Route 28 Outbound

Start at Manassas and Jackson Left on Jackson Take I-240 South Continue regular route

Route 19 Inbound

Travel on I-240 North
Follow I-240 North signs
Take Exit 32 Jackson Avenue
Left on Jackson
Right on Thomas
Right on Chelsea
Right on Manassas
Stop at Manassas and Jackson near
side



Connecting routes: 19, 52, 53

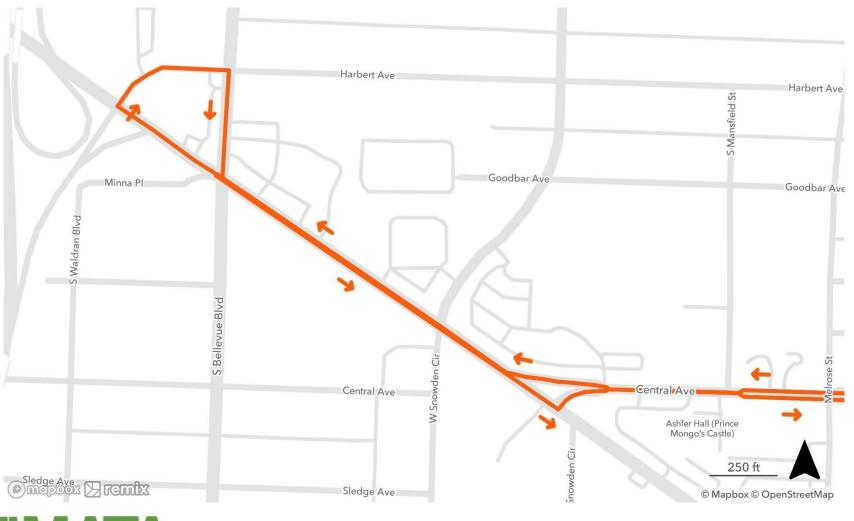


Route 28 Airport



Route 34 Walnut Grove and Central





Directions:

Route 34 Outbound

Start at Harbert and Bellevue

Right on Bellevue

Left on Lamar

Left on Central

Continue regular route

Route 34 Inbound

Head east on Central

Right on Lamar

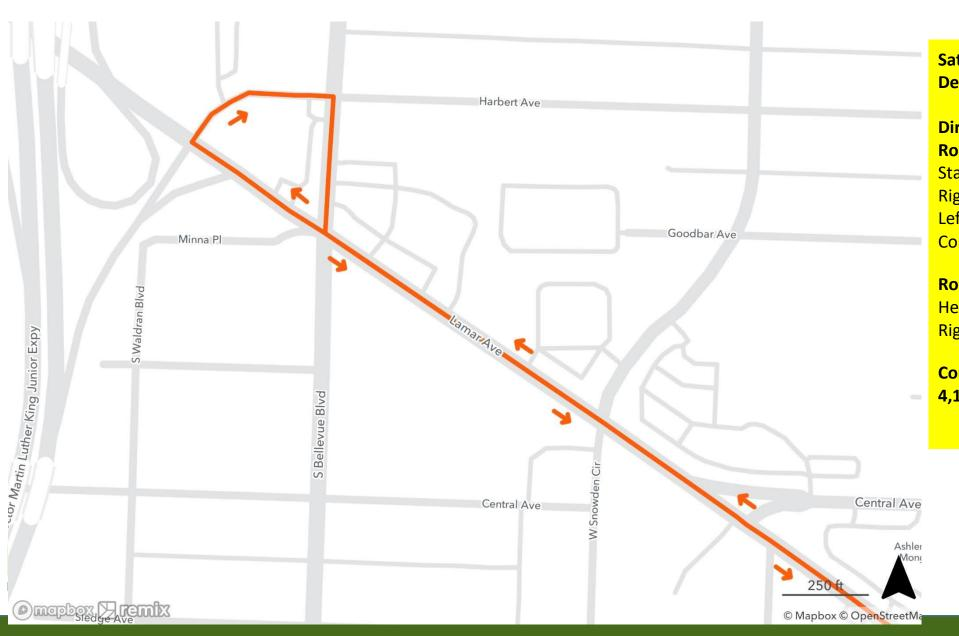
Right on Harbert

Connecting routes: 4,12,13,36,39,42,57



Route 36 Lamar





Directions:

Route 36 Outbound

Start at Harbert and Bellevue Right on Bellevue Left on Lamar Continue regular route

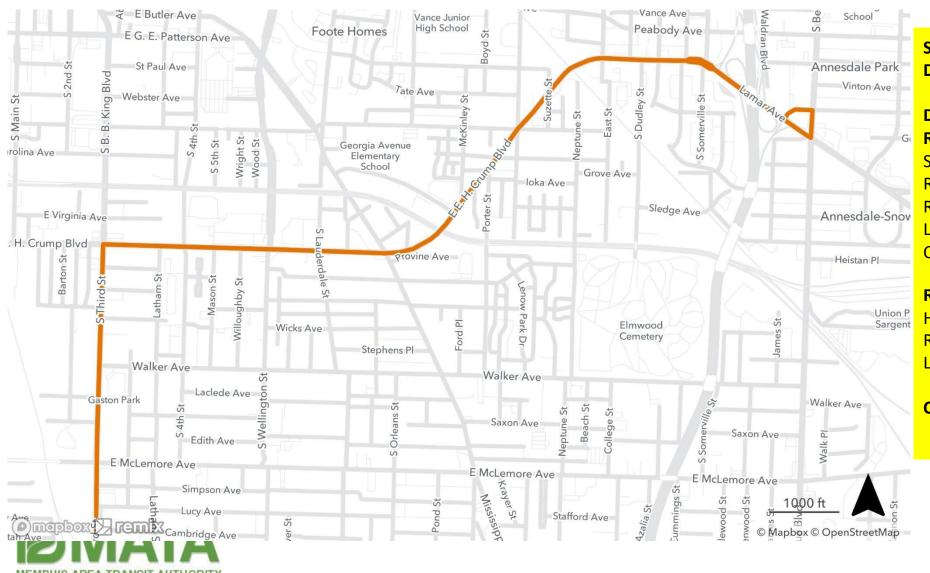
Route 36 Inbound

Head west on Lamar Right on Harbert

Connecting routes: 4,12,13,34,39,42,57

Route 39 S. Third





Directions:

Route 39 Outbound

Start at Harbert and Bellevue
Right on Bellevue
Right on Lamar which becomes Crump
Left on S. Third
Continue regular route

Route 39 Inbound

Head north on S. Third
Right on Crump which becomes Lamar
Left on Harbert

Connecting routes: 4,12,13,34,36,42,57

Route 40 Stage





Directions:
Route 40 Outbound
Start at Greenlaw at N. 3rd
Left on N. 3rd
Continue regular route

Route 40 Inbound
Head south on N. 3rd
Right on Mill
Right on N. Second
Right on Greenlaw

Connecting routes: 8 and 11

Route 50 Poplar





Route 50 Outbound

Start at Madison and Manassas

Left on Dunlap

Right on Poplar

Continue regular route

Route 50 Inbound

Head west on Poplar

Left on Dunlap

Right on Union

Right on Manassas

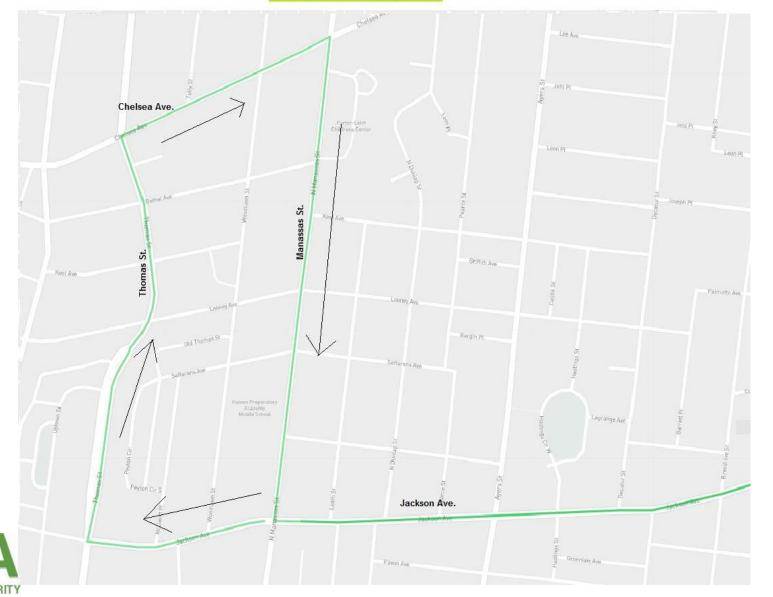
Connecting routes: 1,2

Directions:



St. Jude Marathon Detour

Route 52 Detour



Route 53 Summer

Saturday, December 3, 2022 Detour until 5 p.m.

Directions:

Route 52 Outbound

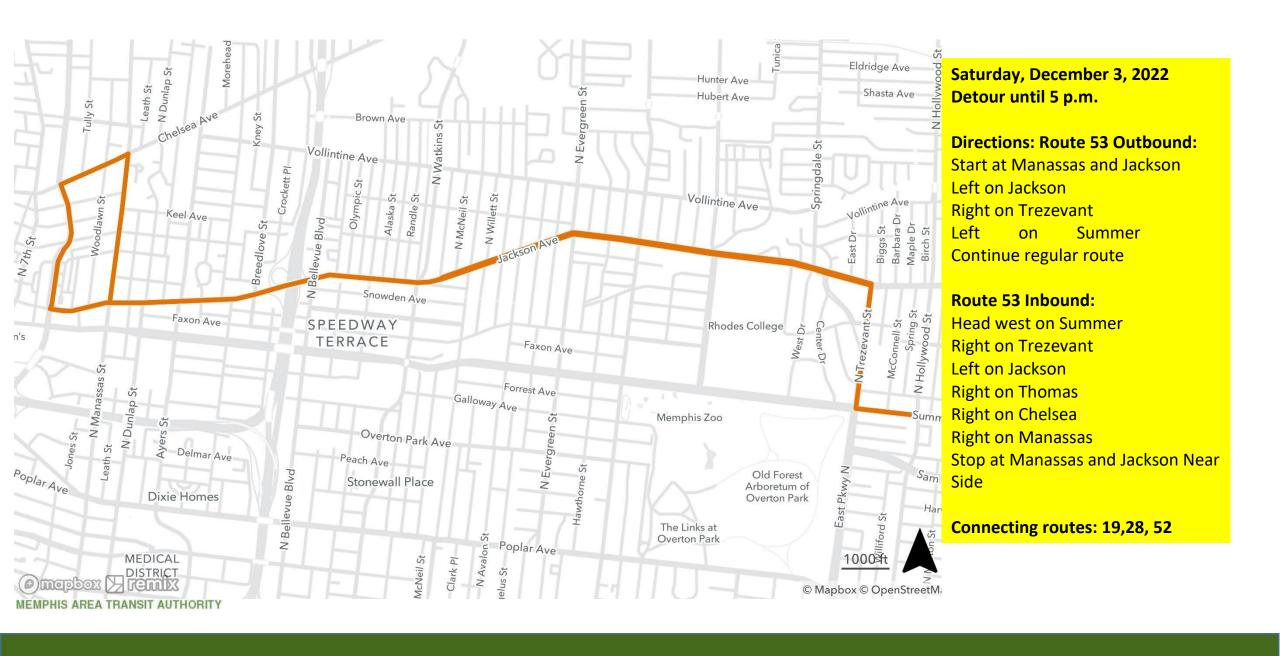
Start at Manassas and Jackson Left on Jackson Continue regular route

Route 52 Inbound

Head west on Jackson
Right on Thomas
Right on Chelsea
Right on Manassas
Stop at Manassas and Jackson near
side

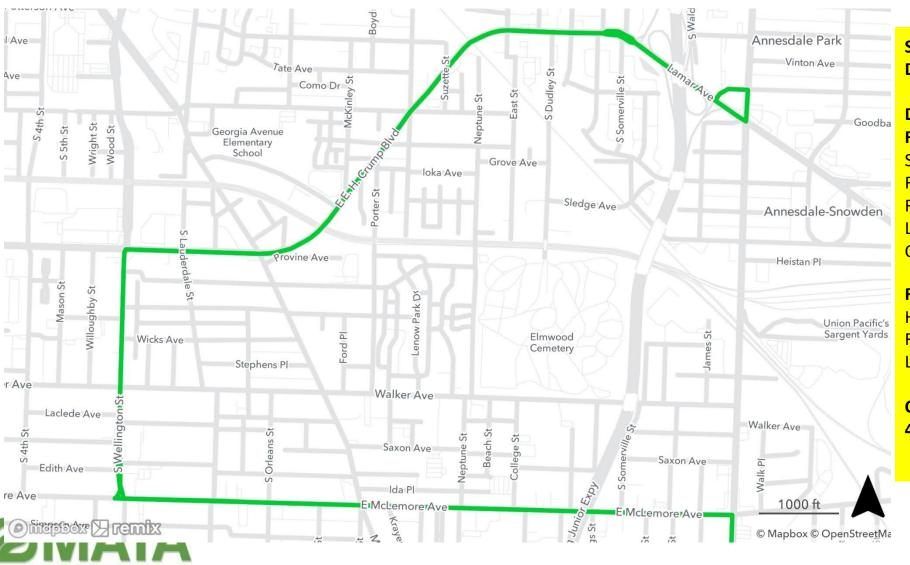
Connecting routes: 19,28,53





Route 57 Park





Directions:

Route 57 Outbound

Start at Harbert and Bellevue
Right on Bellevue
Right on Lamar which becomes Crump
Left on Wellington
Continue regular route

Route 57 Inbound

Head north on Wellington
Right on Lamar which becomes Crump
Left on Harbert

Connecting routes: 4,12,13,34,36,39,42

